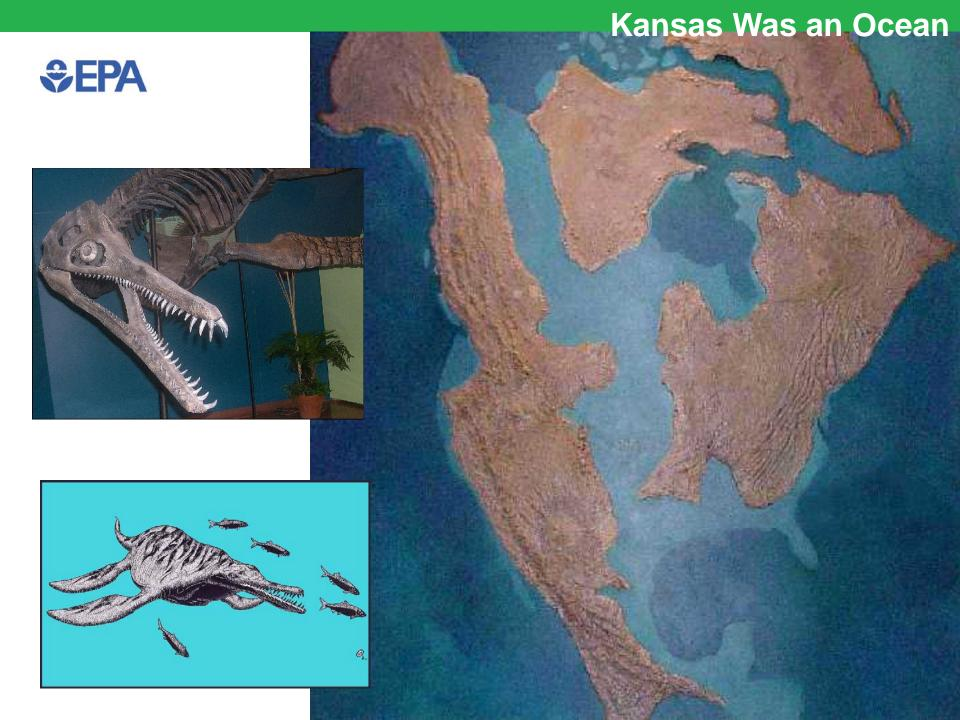
Geospatial Intelligence at the Environmental Protection Agency

Casey McLaughlin, GISP

Mclaughlin.casey@epa.gov

http://blog.epa.gov/bigbluethread





What is EPA?

"Protect Human Health and the Environment"

- Develop and Enforce Regulations
- Give Grants
- Study Environmental Issues
- Sponsor Partnerships
- Teach People About the Environment
- Publish Environmental Information









Cartography Roots



Today:

- EPA
- Whats GeoSpatial
- National Projects
- What we do regionally











http://nationalmap.gov/ustopo/history.html

EPA Cleans up Waste













Geospatial Intelligence

Geospatial Intelligence:

it is the means by which data and information are collected, manipulated, geospatially reasoned, "We don't do GIS, and disseminated to decision-makers.

http://codes.lp.findlaw.com/uscode/10/A/I/22/IV/467

which data and information are "We don't do GIS, we do Spatial IT on the spatial web"

Paul Ramsey "Spatial IT and the Spatial Web" at FOSS, 2012

"The map as Information Ecology"

Blaise Aquera Y Arcas Microsoft Bing Maps Architect

"Earth is the metaphor for organizing information"

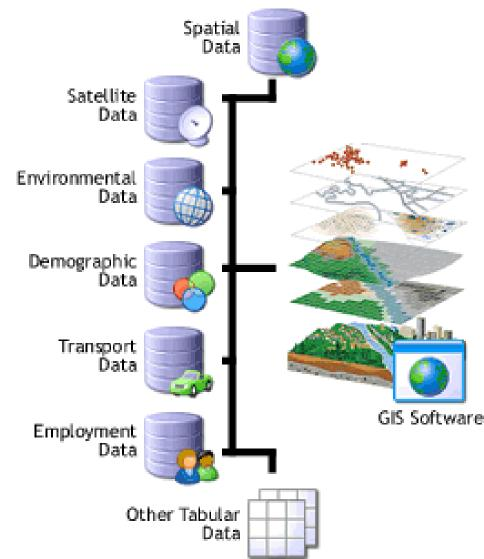
Michael Goodchild Author and Professor



Geospatial Intelligence

GIS is evolving

Data into Decisions



/



National Activities

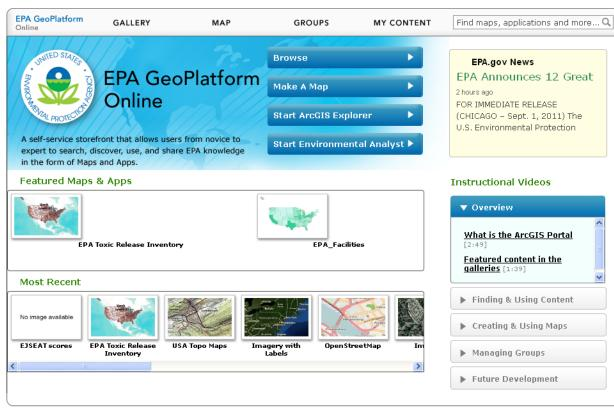
Geospatial Information from Washington D.C. out

- 18k spread across 10 regions and many offices
- Standard Map Interfaces
- Data Discovery
- Transparency
- US EPA Geoplatform
- > FRS and Envirofacts
- Environmental Data Gateway

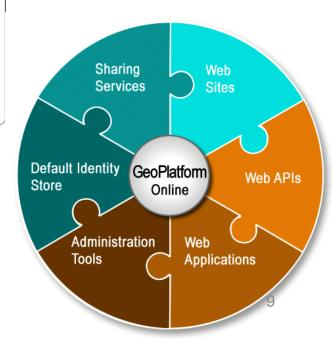




EPA'S GeoPlatform



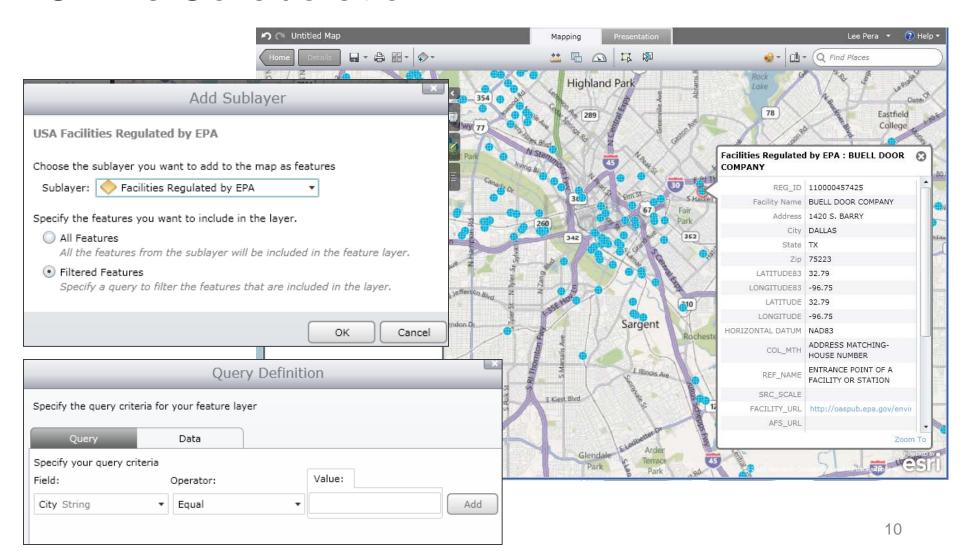
EPA Home | Privacy and Security Notice | Comments and Suggestions | Contact Us





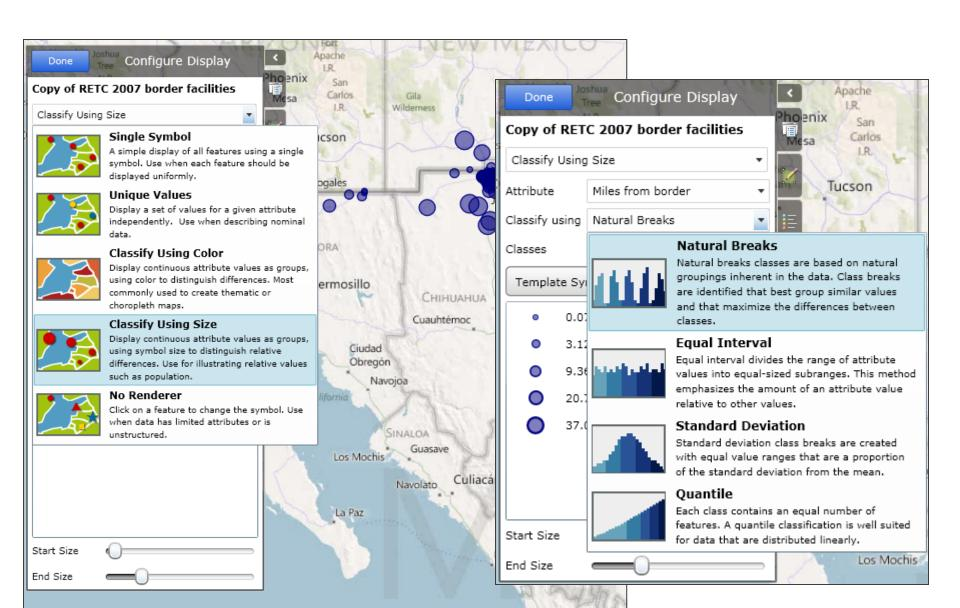
EPA'S GeoPlatform

Online Collaboration

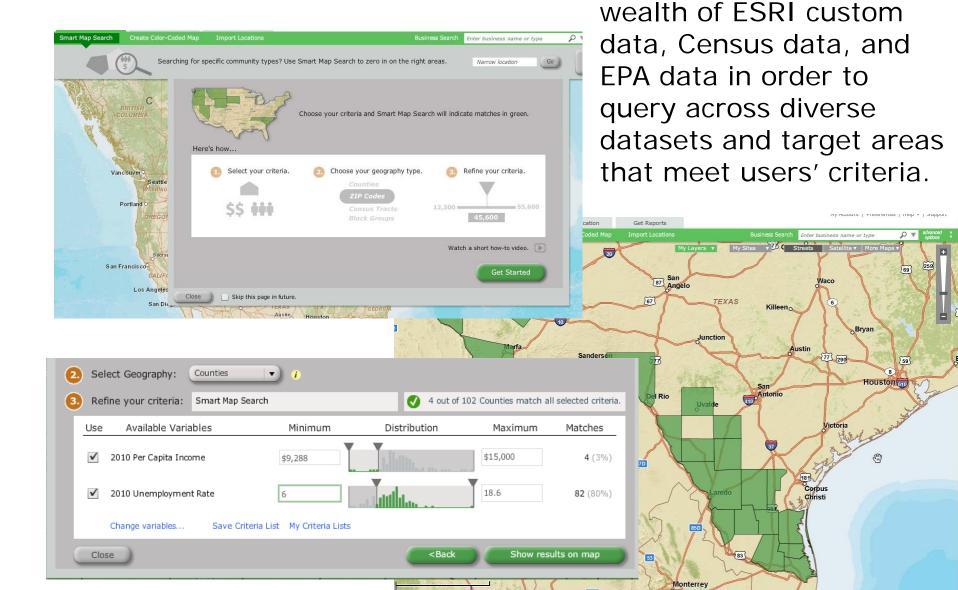




Users have many options for classifying and displaying data





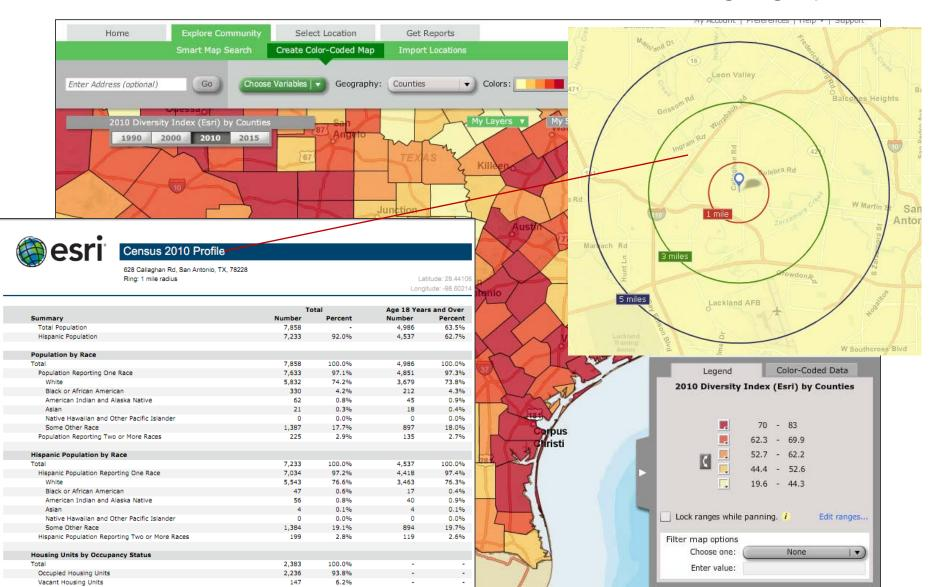


Environmental Analyst

allows users access to a



Users can then create custom reports and maps comparing variables across geographies





National Projects

Data Publishing Resources

NCC Shared Hosting Virtual Servers







Data Extraction & **Translation Tools**

EPA Clip N Ship Your Data Regional Data Program Data http://edg.epa.gov/clipship

EPA FME Server



Transform Exchange Distribute

Data Download Storage



EPA Public Downloads gdb, shp, kml, csv

http://edg.epa.gov/data/Public



EPA Internal Downloads Requires user login

Data Visualization & Analysis Tools



Geospatial Platform Online

Load CSV, txt, or KML Files from your desktop for display & sharing within a web map

https://epa.maps.arcgis.com

Data Reuse Resources

National EPA Data Services

Internet Services EPA Facility Data



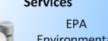
Ecoregions Waters Services http://geodata.epa.gov/arcgis/ rest/services/

Intranet Services



SSURGO, STATSGO Dun & Bradstreet Fed. Boundaries

Data Discovery Services



Environmental Dataset Gateway (EDG)

Metadata Links to data sets and services Links to external resources

http://edg.epa.gov http://edg.epa.gov/EME

Deploy your data as services for access by your customers.

Save resources by using a shared environment with ArcGIS Server, ArcSDE and data storage.

Use the sandbox servers for testing purposes. > More Info

Allow customers to select your data for their area(s) of interest, choose an output format, and download to their local > More Info machines.

Utilize data transform & aggregation services to flow data from one source to another.

> More Info

Utilize free storage space to place your data files (shp, gdb, kml, csv) for easy access by your customers.

You manage the data at the servers through ftp. You control access to anonymous or logged in users.

> More Info

Make use of free, online mapping tools to create web-based maps, reports, or simple applications.

Load services or local files and configure the display.

Share simple, web-based maps with your clients.

> More Info

Utilize pre-existing data services in your apps or maps.

Contribute your data to national data services.

Save time & resources by using pre-existing data services if they meet your requirements

> More Info

Contribute metadata to allow customers to find your data through search or browse.

Link to your metadata from services, apps, and websites.

Document once, use in many locations

> More Info



Envirofacts allows you to search multiple environmental databases for facility information, including toxic chemical releases, water discharge permit compliance, hazardous waste handling processes, Superfund status, and air emission estimates.



Envirofacts communicates facility locations and delivers facility information to interested users

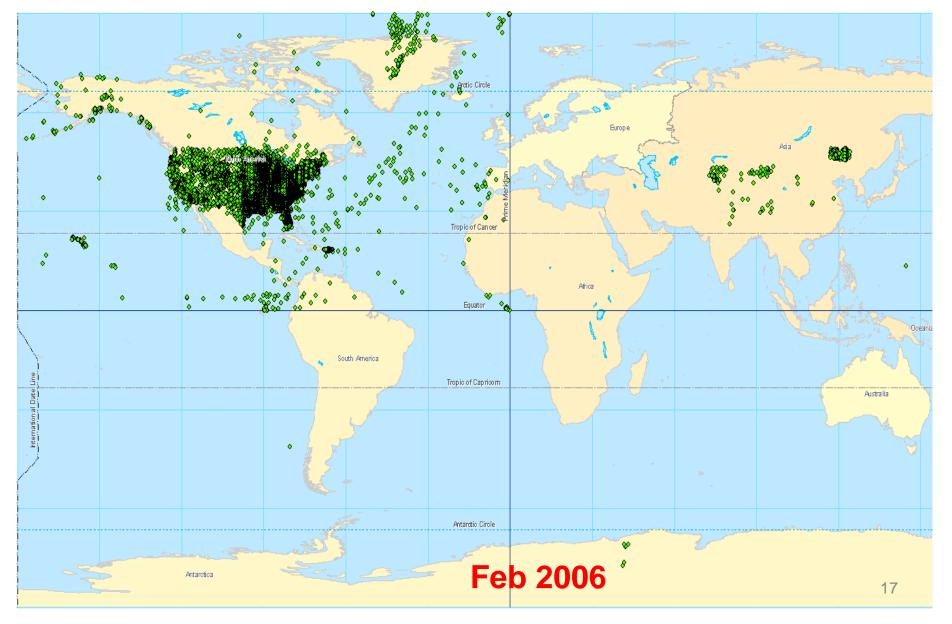




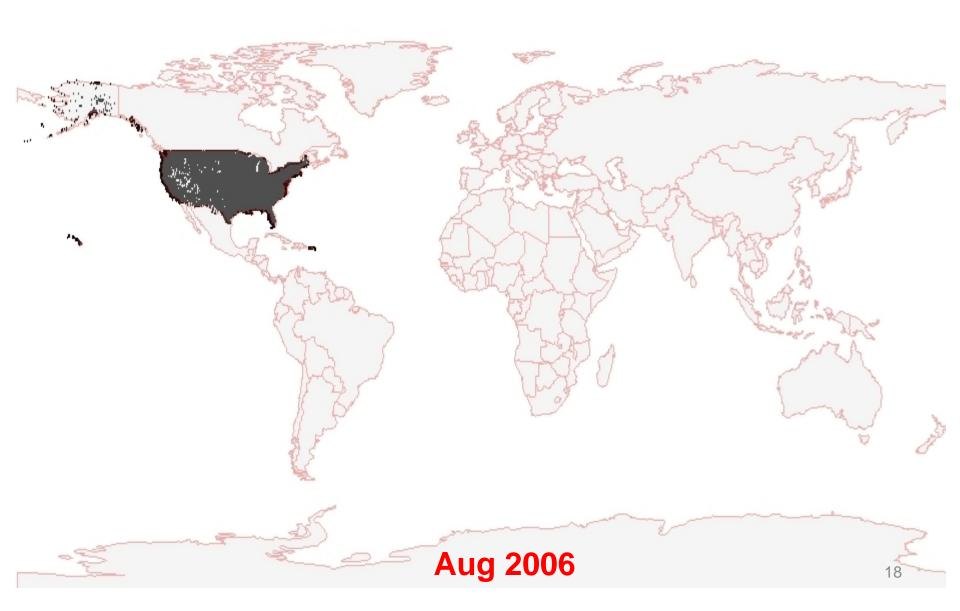
The Agency Repository of Places of Environmental Interest

- Creates a single, integrated set of facility identification information
 - Environmental Interests
 - Locational Coordinates
 - Affiliation
- Provides links to EPA's media information systems
- Conforms to the Data Standard
- Verifies the quality of data, including the linkages to EPA and State systems









SEPA Environmental Data Gateway (EDG)

- Satisfying the Need for GIS Data
 - Data User Needs
 - Easily find and access data
 - Understanding what the data are all about
 - Finding data that contains the right content
 - Finding data in a useful format
 - Data Provider Needs
 - Easy metadata management
 - Making data accessible to others
 - Providing documentation with data
 - Understanding who is using my data.....

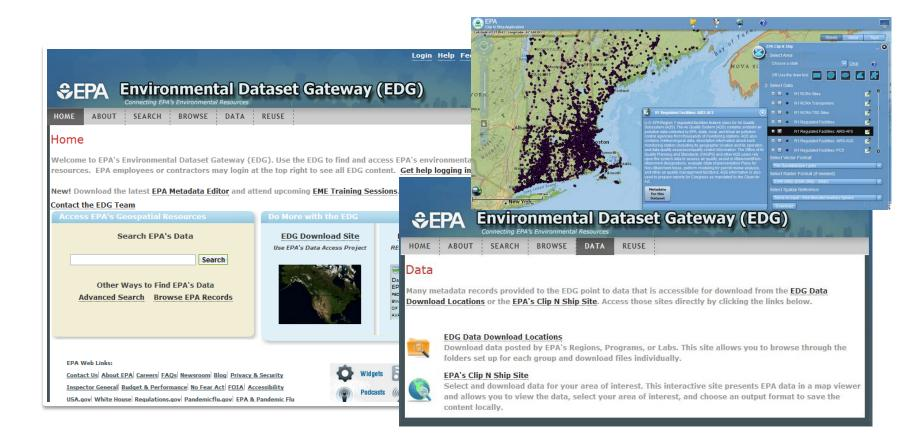








SEPA Environmental Data Gateway (EDG)



(http://edg.epa.gov)

















Training & Logistics Aka the "Cave" 22

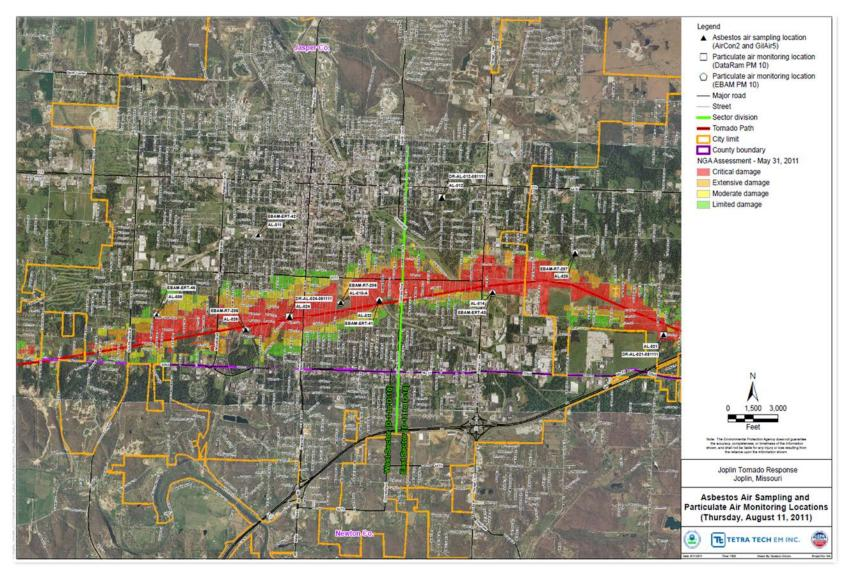
Emergency Response





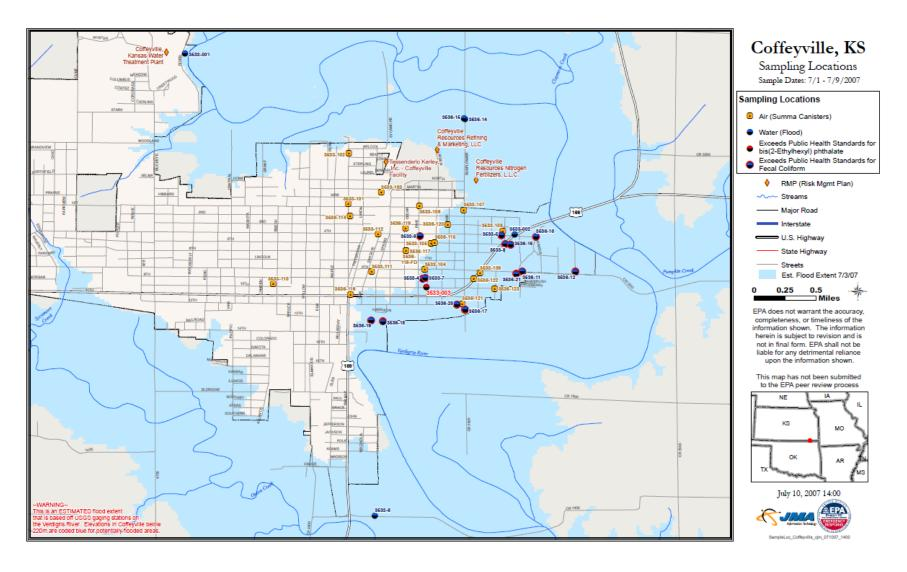
Tornado Path





Flooding Areas





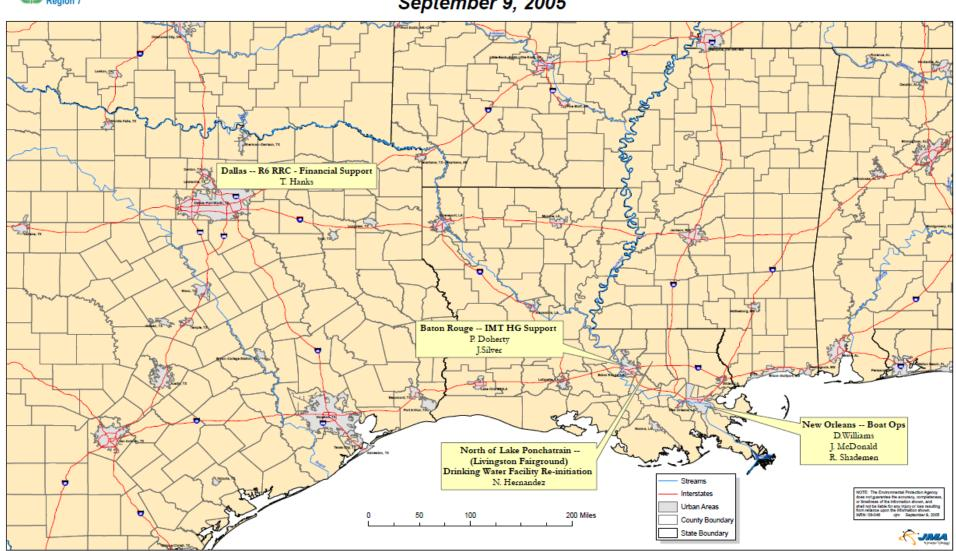
Hurricane Deployment



What we do regionally

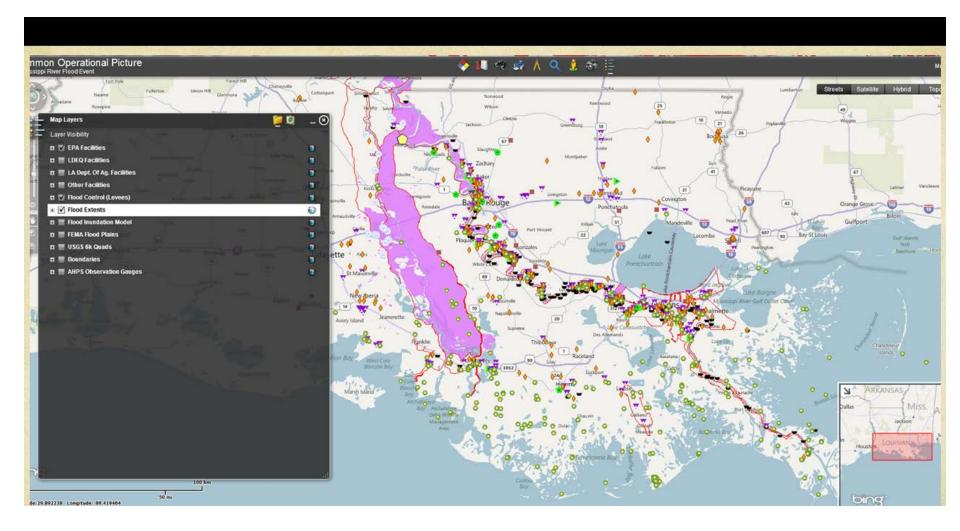


EPA Region 7 Staff Deployed in Response to Hurricane Katrina September 9, 2005





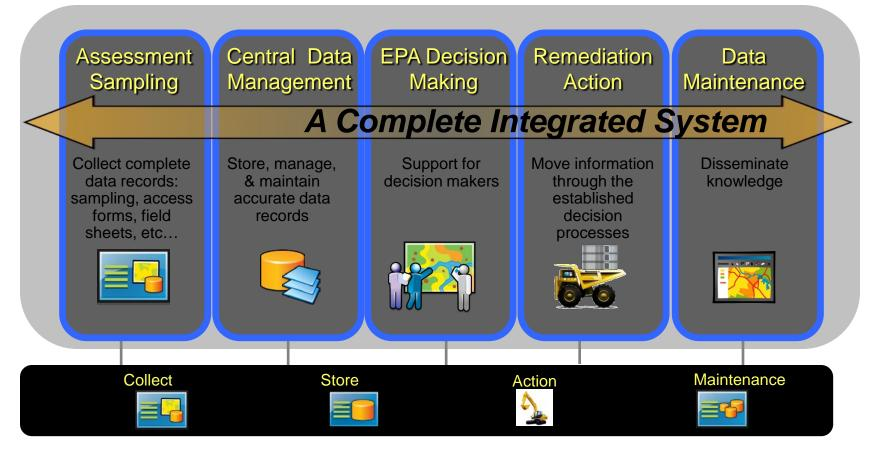
Hurricane Applications Support What we do regionally



Lead Remediation



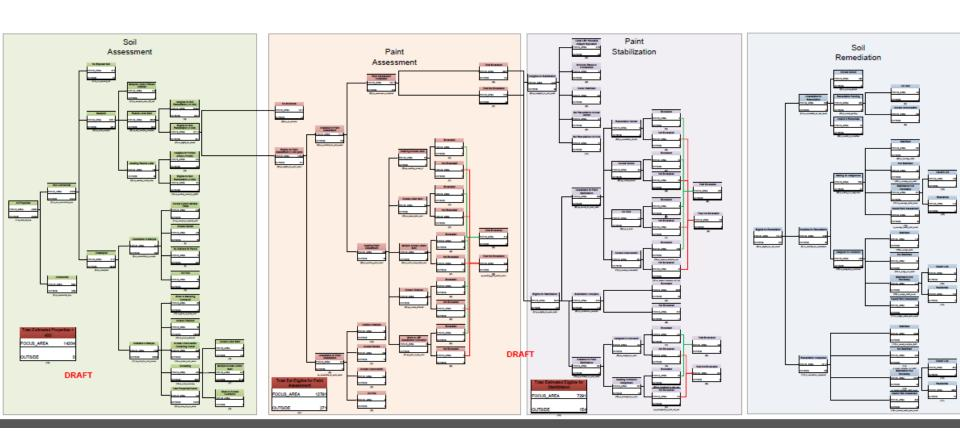
What we do regionally



"Using **all the tools** at our disposal, including enforcement and compliance efforts, we will continue to focus on making safer, healthier communities."

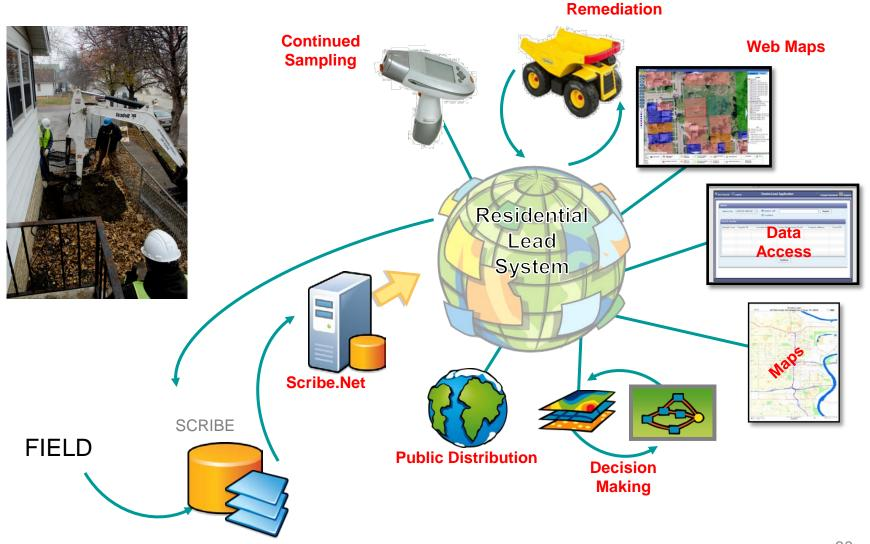


Lead Remediation Process Support



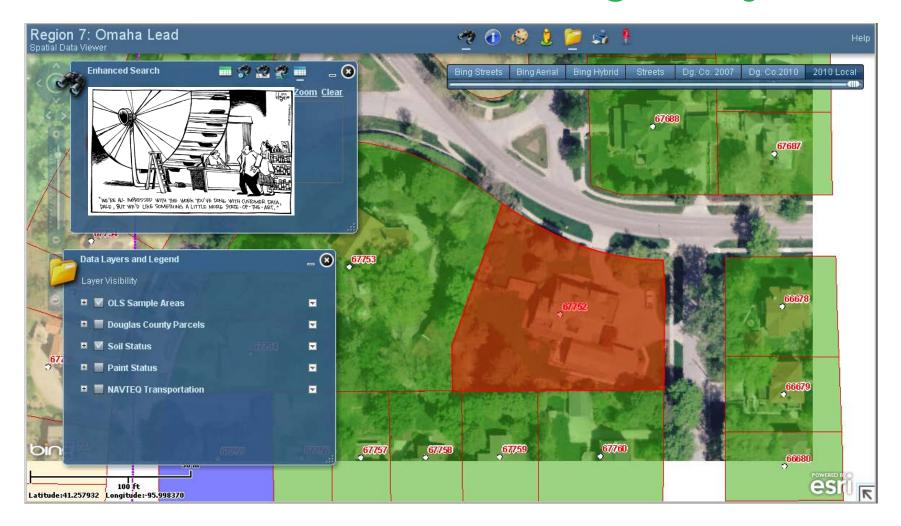
Comprehensive Data System





Web Mapping





Site Assessment Maps

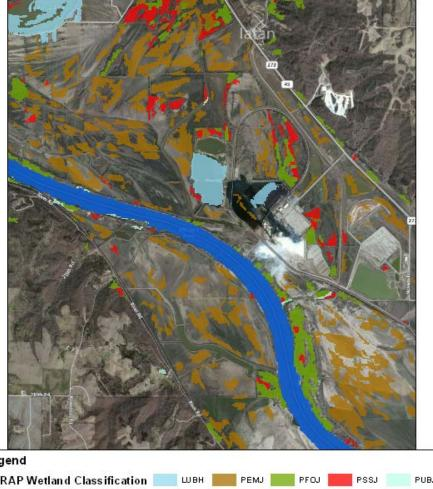








Photo-interpretation







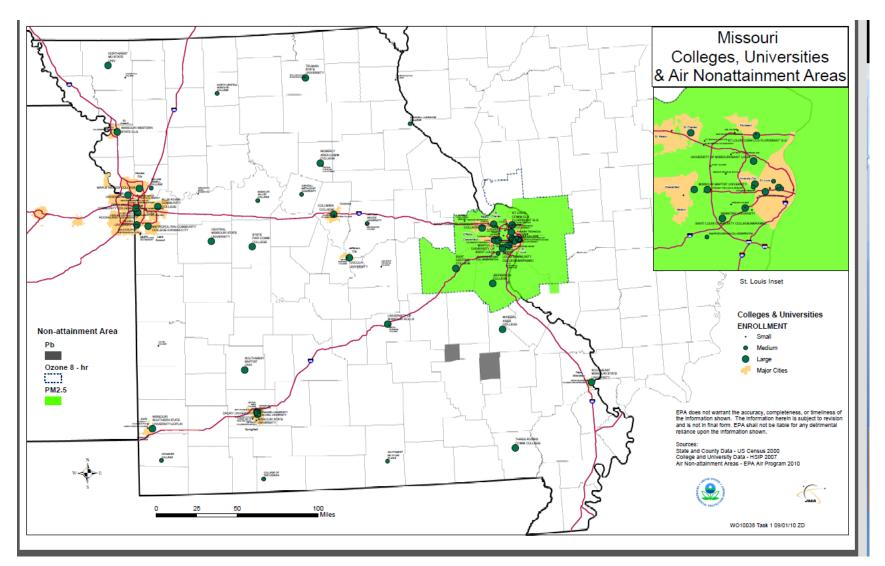


GIS Analysis







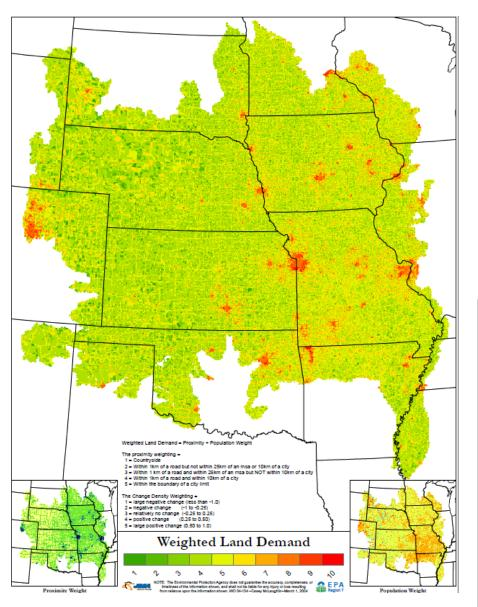


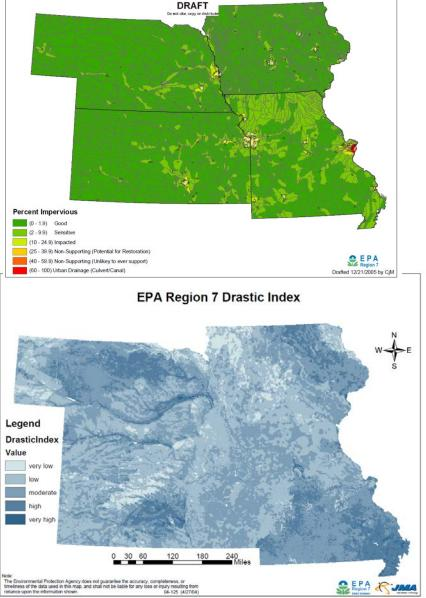
GIS Analysis



What we do regionally

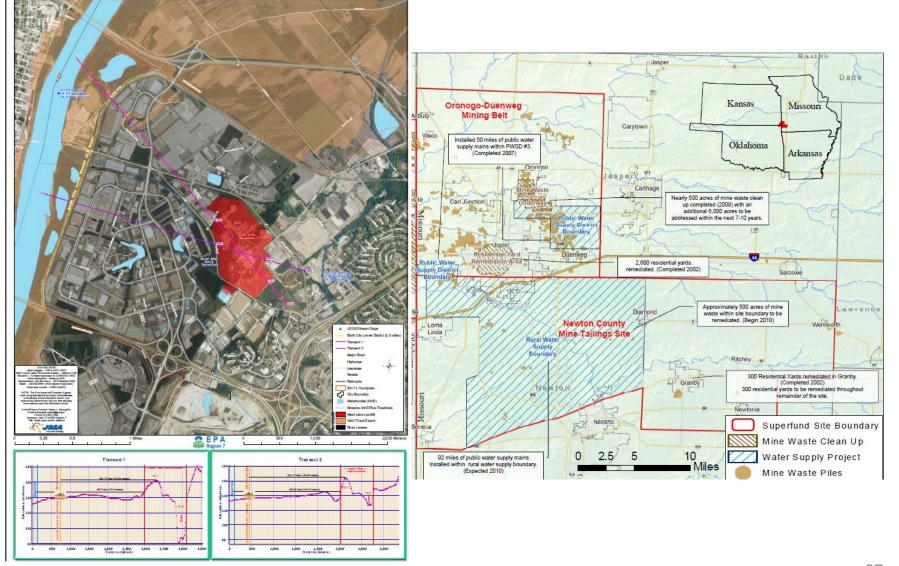
Region 7 Impervious Surface Analysis





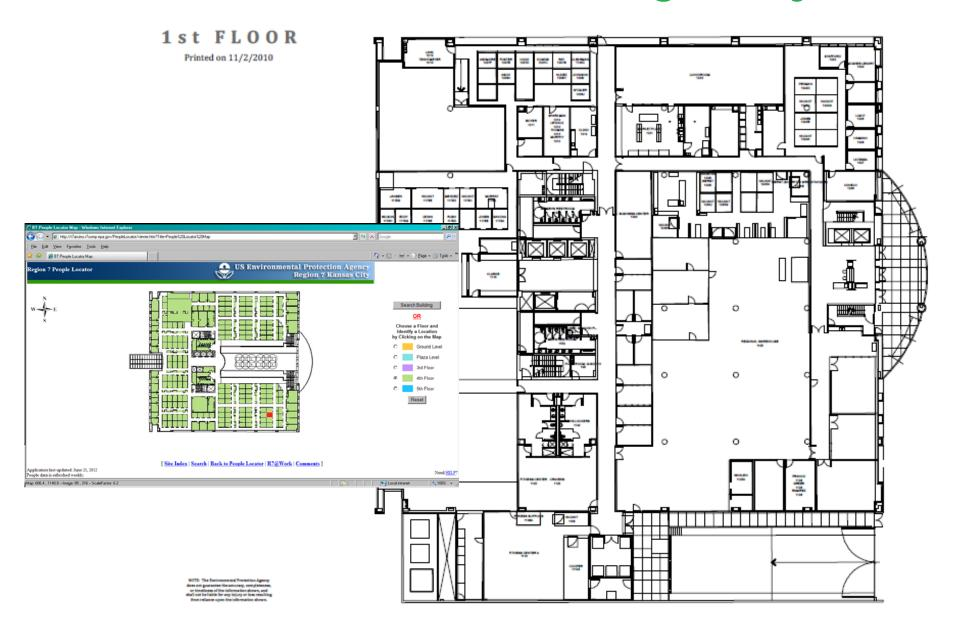
GIS Analysis and Mapping





Building Logistic Support





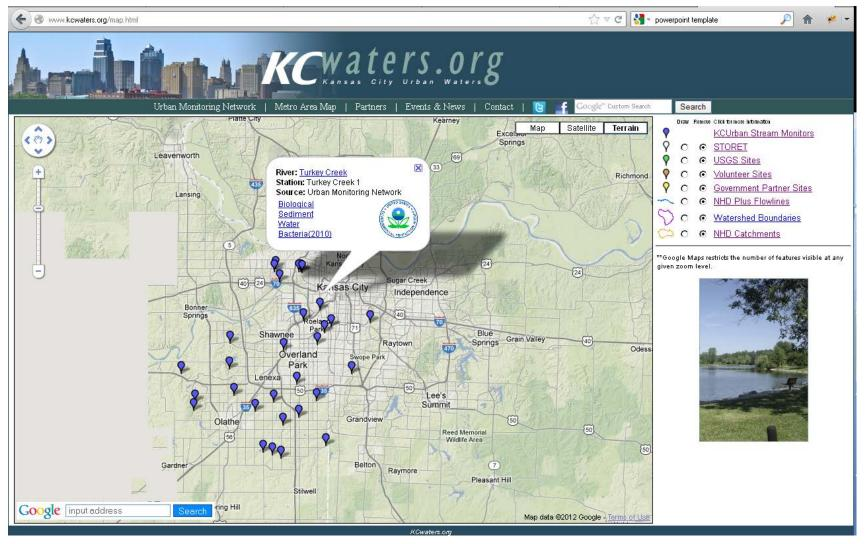






ŞEPA

Regional Water Quality Data and Communication What we do regionally



Regional Water Quality Data and Communication











Regional Water Quality Data and Communication









What we do regionally

What do I typically do?

- Make sure stuff runs web services, data, web, etc.
- Provide GIS guidance answer questions!
- Program web interfaces mostly data, some mapping
- Make Maps
- Communications
- Make/manipulate data sort spreadsheets, look at imagery, geocode, etc
- Meta-Data and other data management



Geospatial Intelligence at the Environmental Protection Agency

Casey McLaughlin, GISP

Mclaughlin.casey@epa.gov

http://blog.epa.gov/bigbluethread